


JOIN US TO ENVISION GATEWAY PARK







#### **Information and Engagement**

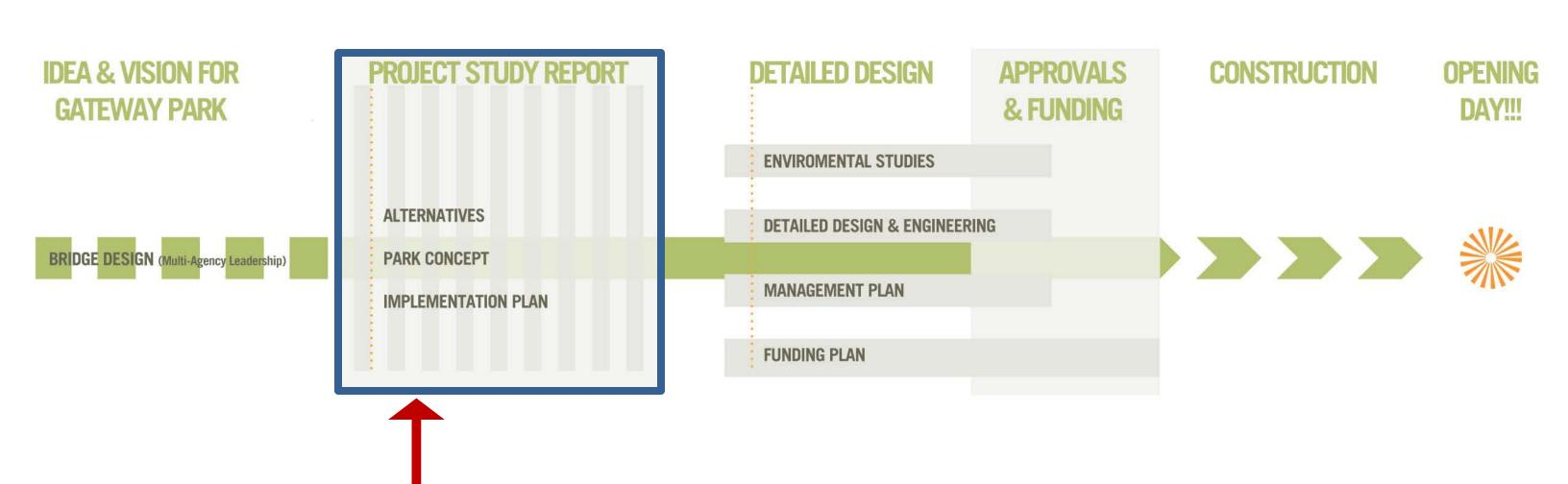
- 1. Project Study Report Our Work Alternatives
  Analysis
  Implementation
- 2. Foundations for Park Planning
  The Role of a Park
  What We Have Learned
  Program for Gateway Park
- 3. Community Engagement Key Questions Goals and Objectives Program

# 1 Our Work: Park Concept and Action Plan

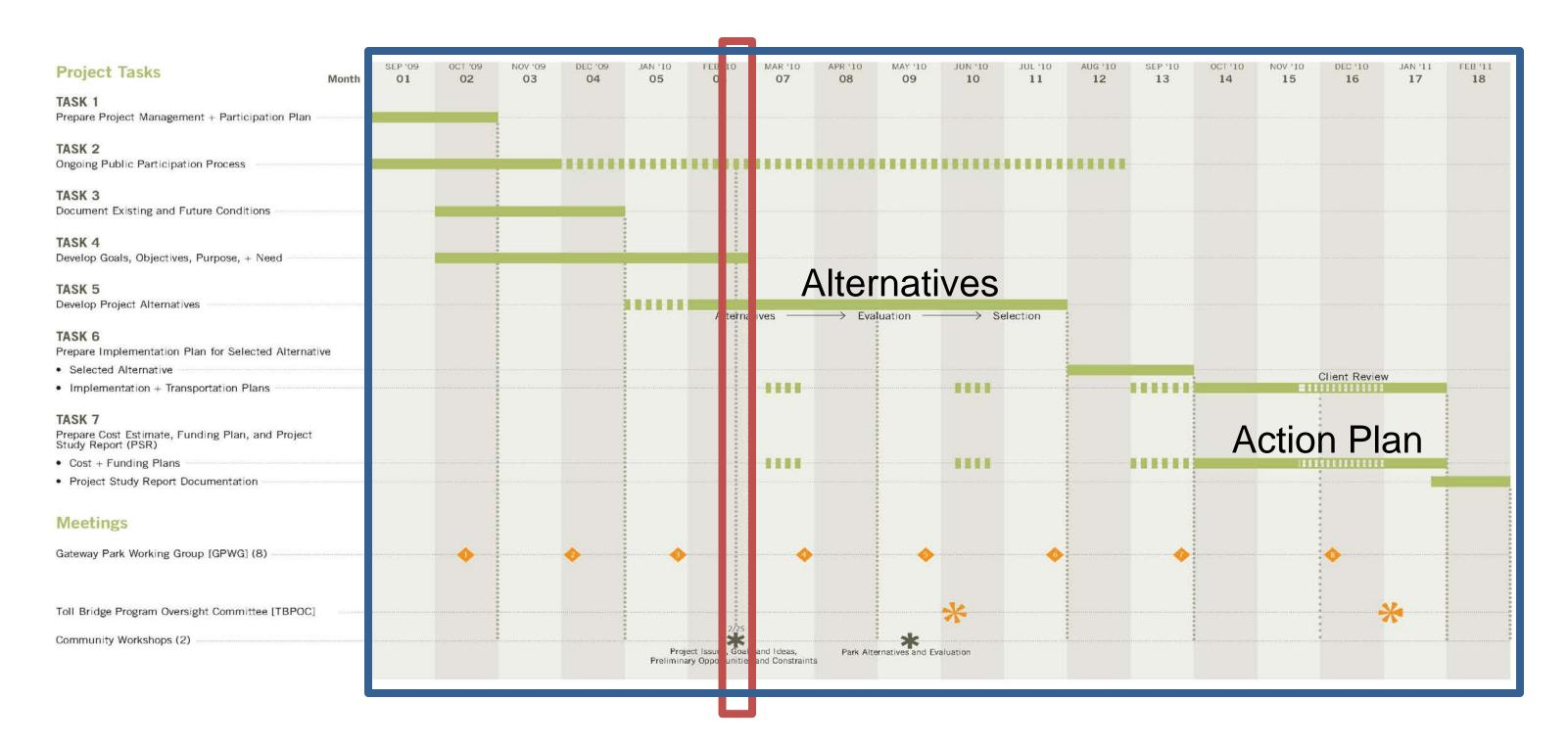
- Site Analysis
   Access
   Ecology,
   Infrastructure
- Park Concept
  Goals
  Program Potentials
  Design Opportunities
- Implementation
  Costs
  Funding
  Operations

#### **Process**

**Tonight** 



#### Schedule



Tonight's Meeting

#### **Outreach for Public Involvement**

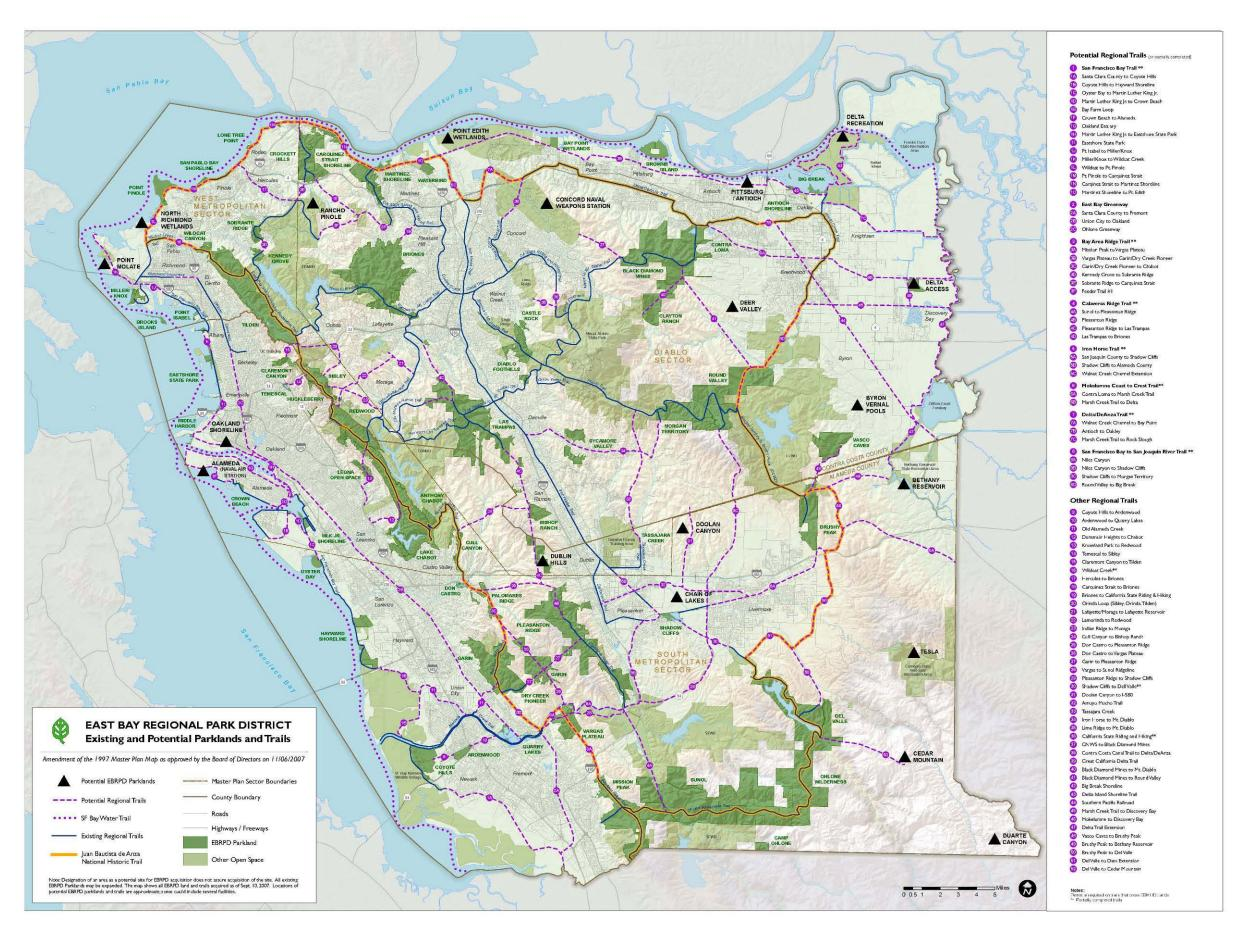
Outreach ... Share Information ... Engage ... Listen ... Respond

Follow up calls.....over 100 calls

# What is the Role of a Park?

- Pleasure and Public Health
- Community Building
- Recreation
- Bridge Anchor and Gateway
- Access to Water
- Regeneration
- Assets for Development
- Stormwater Management
- Connections

#### PARK HISTORY: PLEASURE AND PUBLIC HEALTH



The East Bay Regional Park District will preserve a priceless heritage of natural and cultural resources open space, parks and trails for the future and will set aside park areas for enjoyment and healthful recreation for generations to come. An environmental ethic guides us in all that we do.

### PARKS: COMMUNITY BUILDING













#### **PARK HISTORY: RECREATION**

















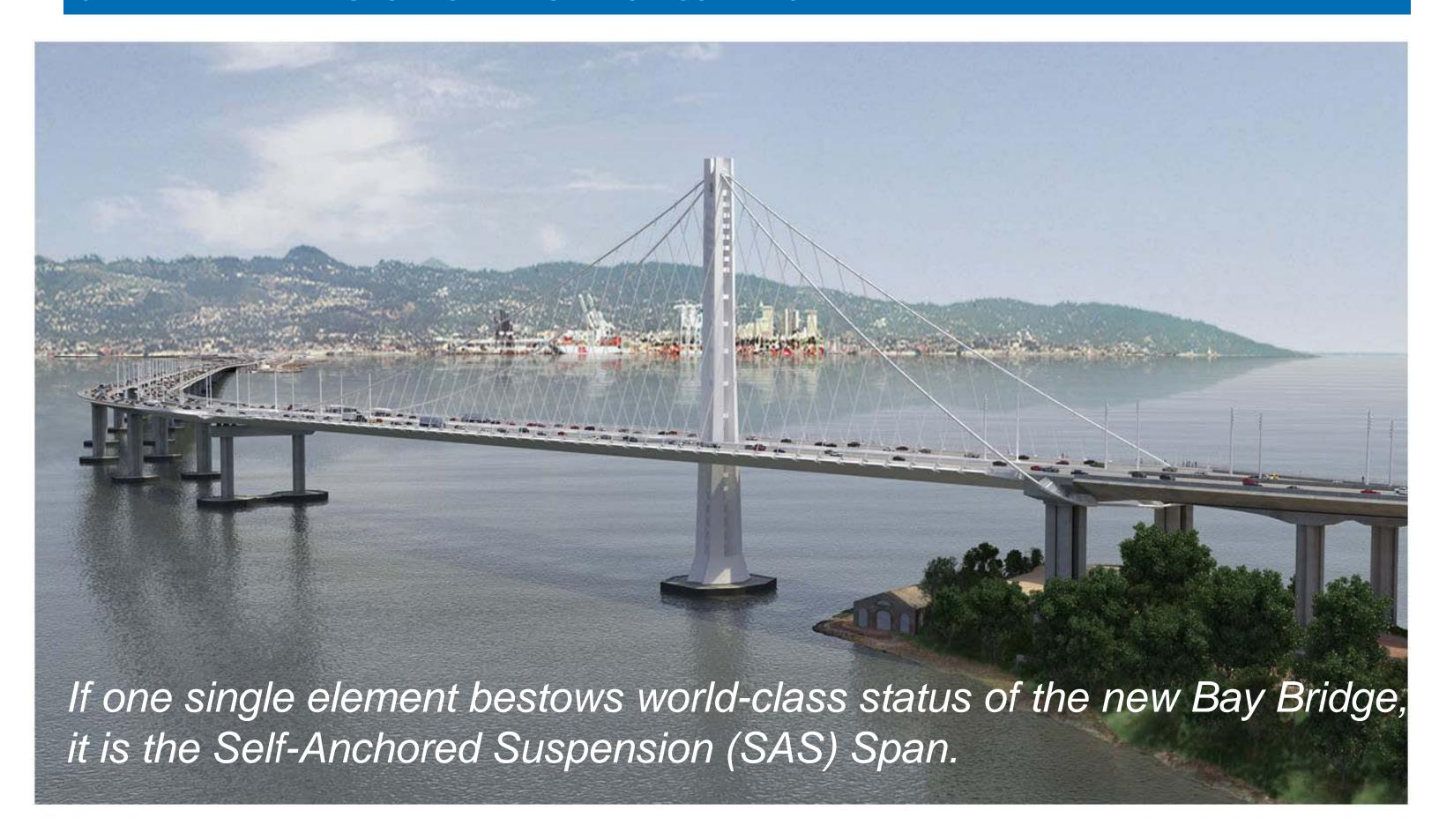









#### **GATEWAY PARK: ANCHOR FOR A WORLD CLASS BRIDGE**

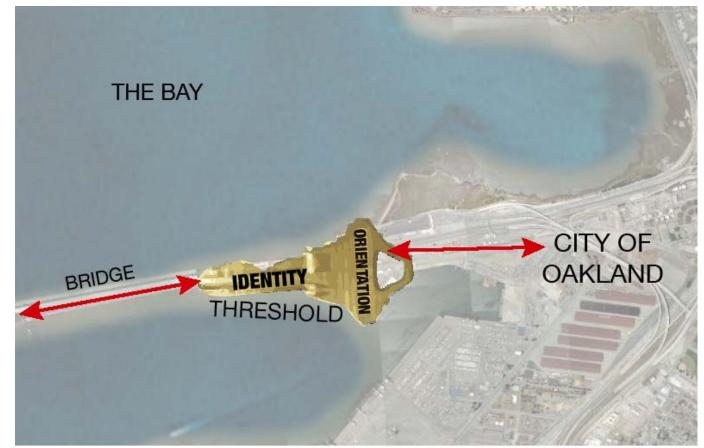


#### PARK: BRIDGE ANCHOR AND GATEWAY




#### PARK: BRIDGE ANCHOR AND GATEWAY






#### **PARK: ACCESS TO WATER**









# **GASWORKS PARK, SEATTLE**





### **SOCRATES SCULPTURE PARK**









#### PARKS: REGENERATION: LANDSCHAFTSPARK DUISBERG NORD



#### ASSET FOR DEVELOPMENT: NOVARTIS PHARMACEUTICALS, BASEL














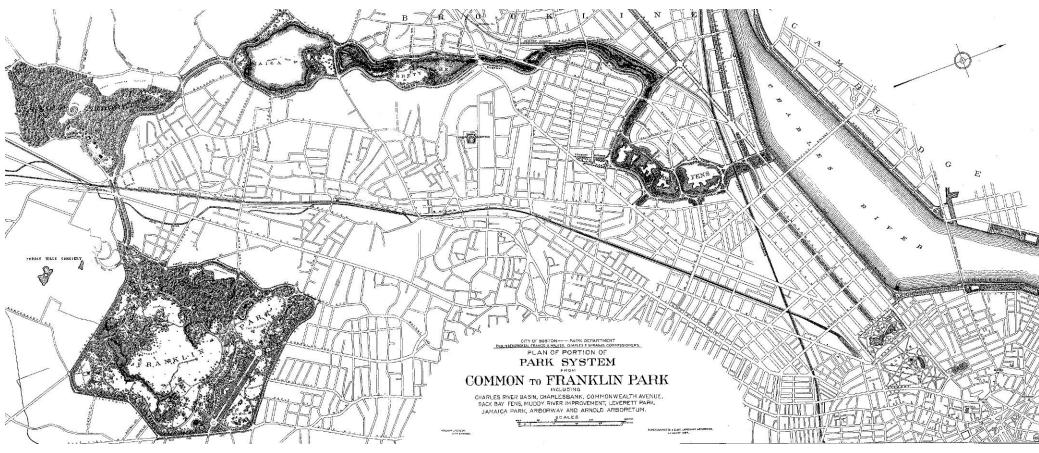





#### PARKS: STORMWATER MANAGEMENT



#### **PARKS: CONNECTIONS**













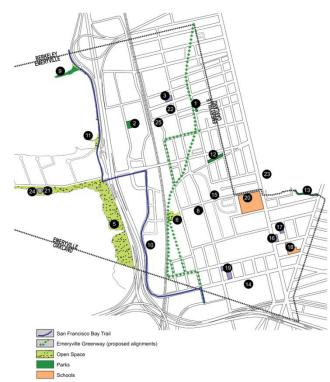
# CONNECTIONS: BUFFALO BAYOU, HOUSTON



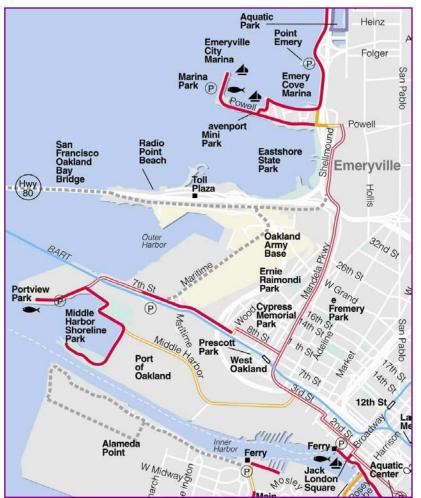


#### **CONNECTIONS: LOCAL TRAILS**







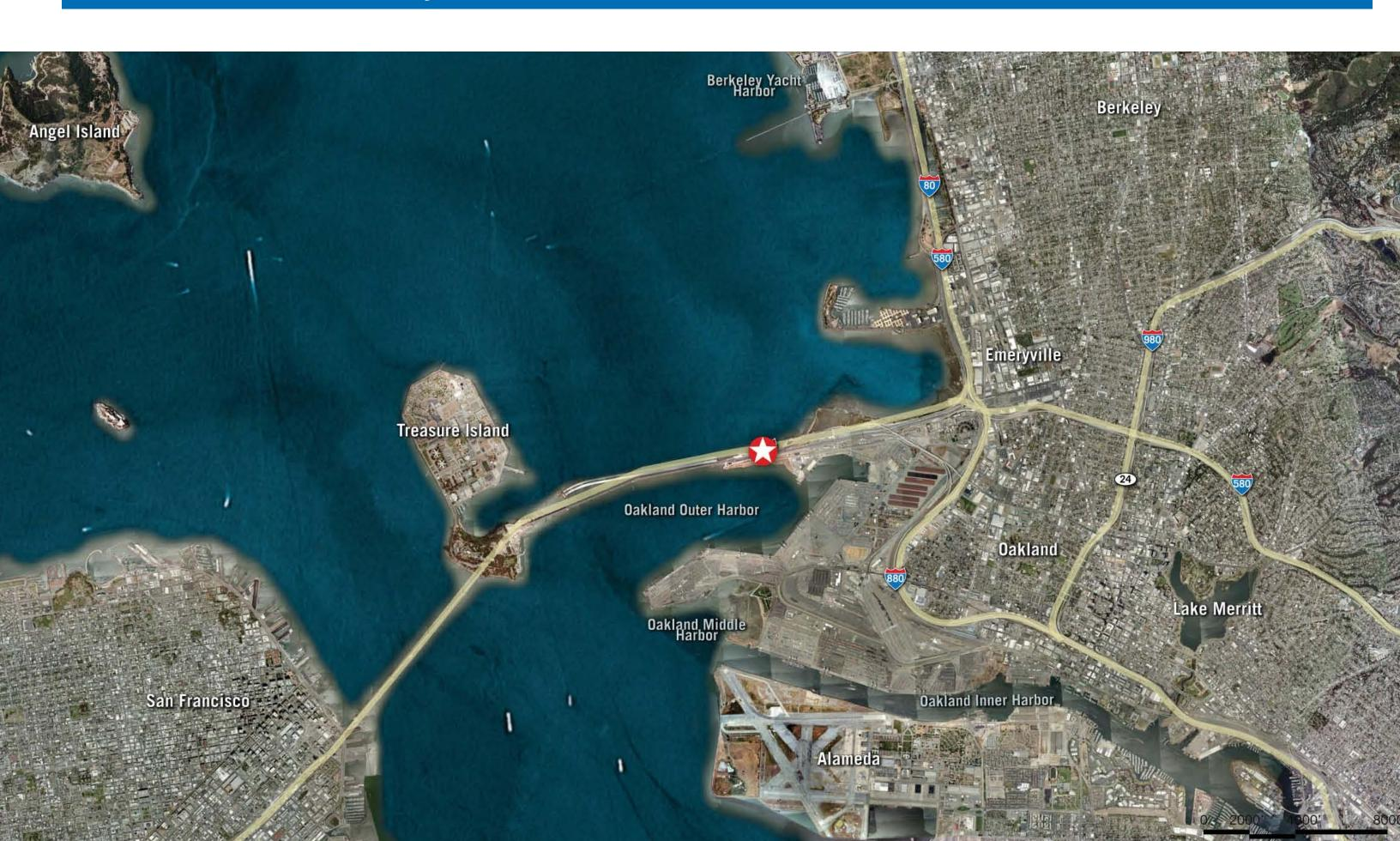


# What have we learned?

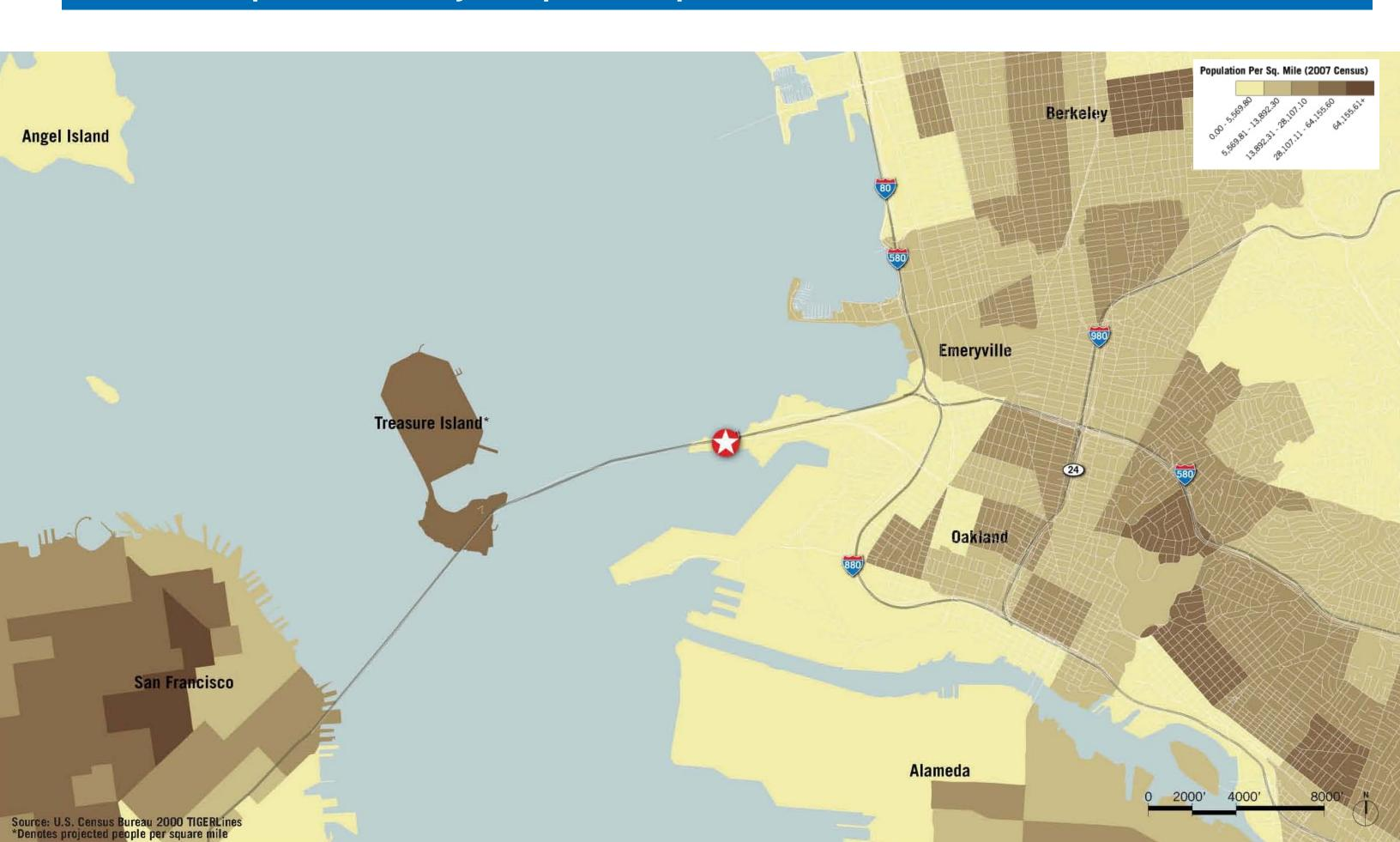
- Context
- Ecology
- Site Structures, Easements and Utilities
- Access
- Landscape Observations



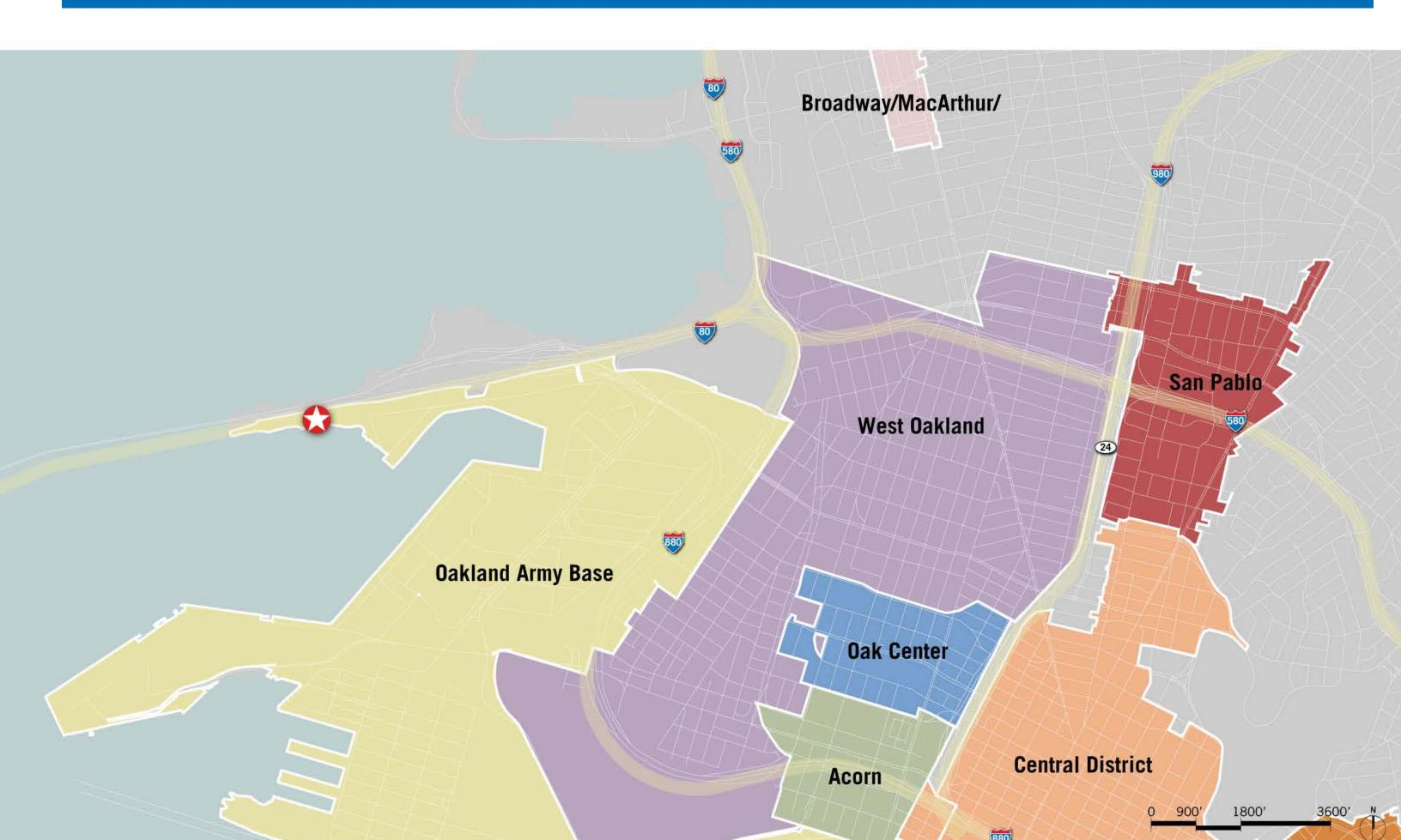
### **CONTEXT: Place in the Bay**



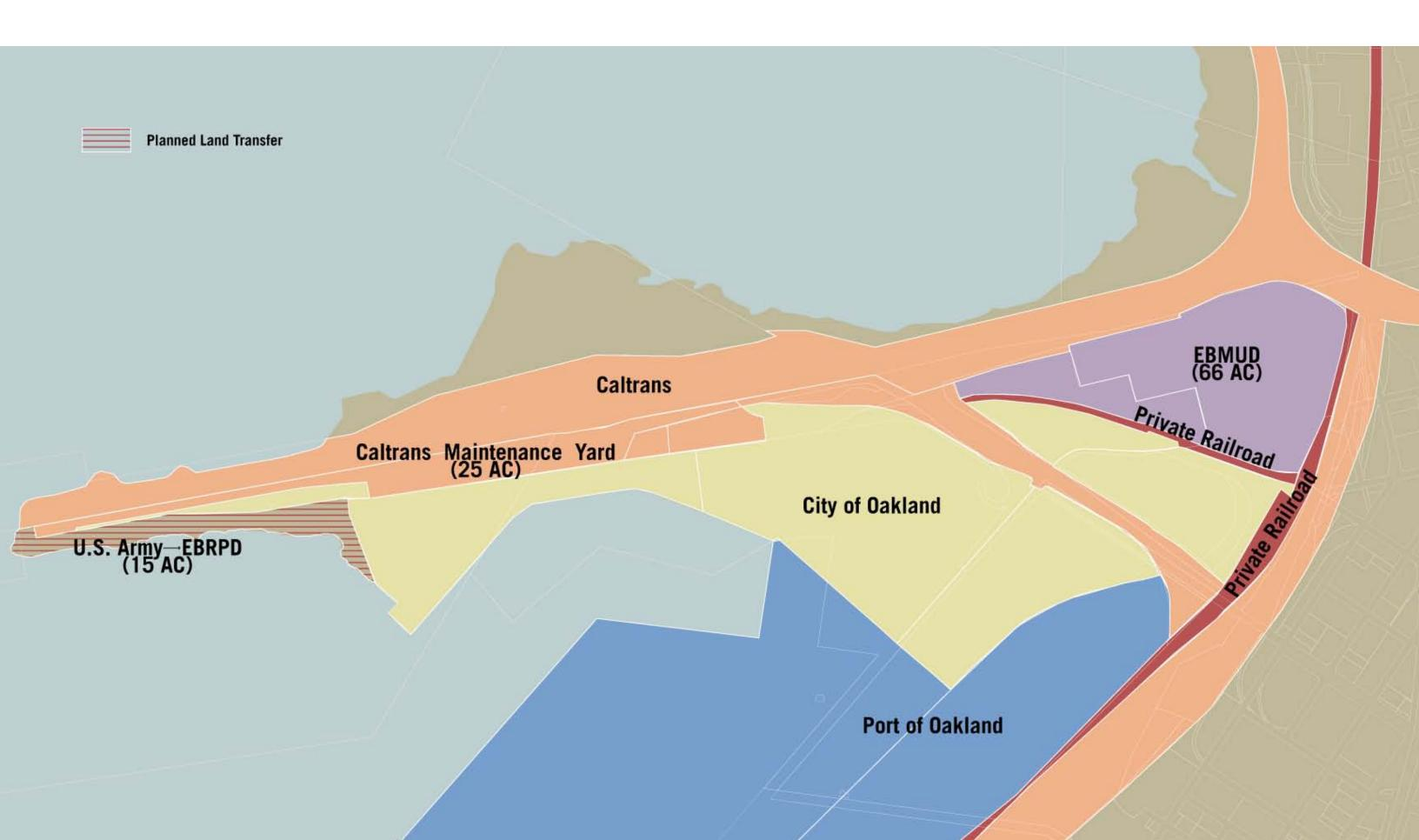
#### **CONTEXT:** Population Density (People Per Square Mile)



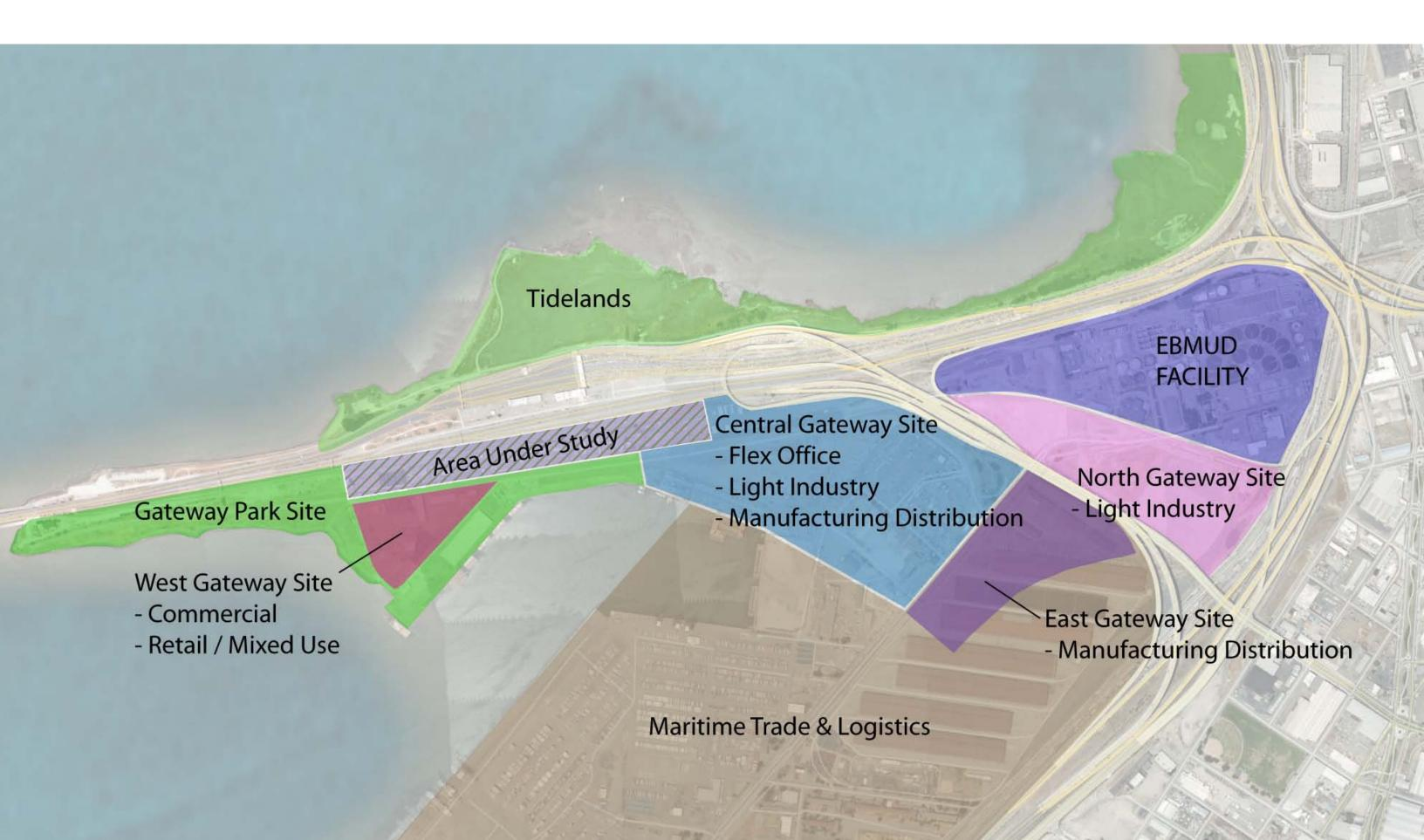
#### **CONTEXT: Oakland Redevelopment Areas**



### **CONTEXT: Land Ownership**



#### **CONTEXT:** Future Land Use



# What have we learned?

- Context
- Ecology
- Site Structures, Easements and Utilities
- Access
- Landscape Observations



### **ECOLOGY: Existing Ecological Conditions**

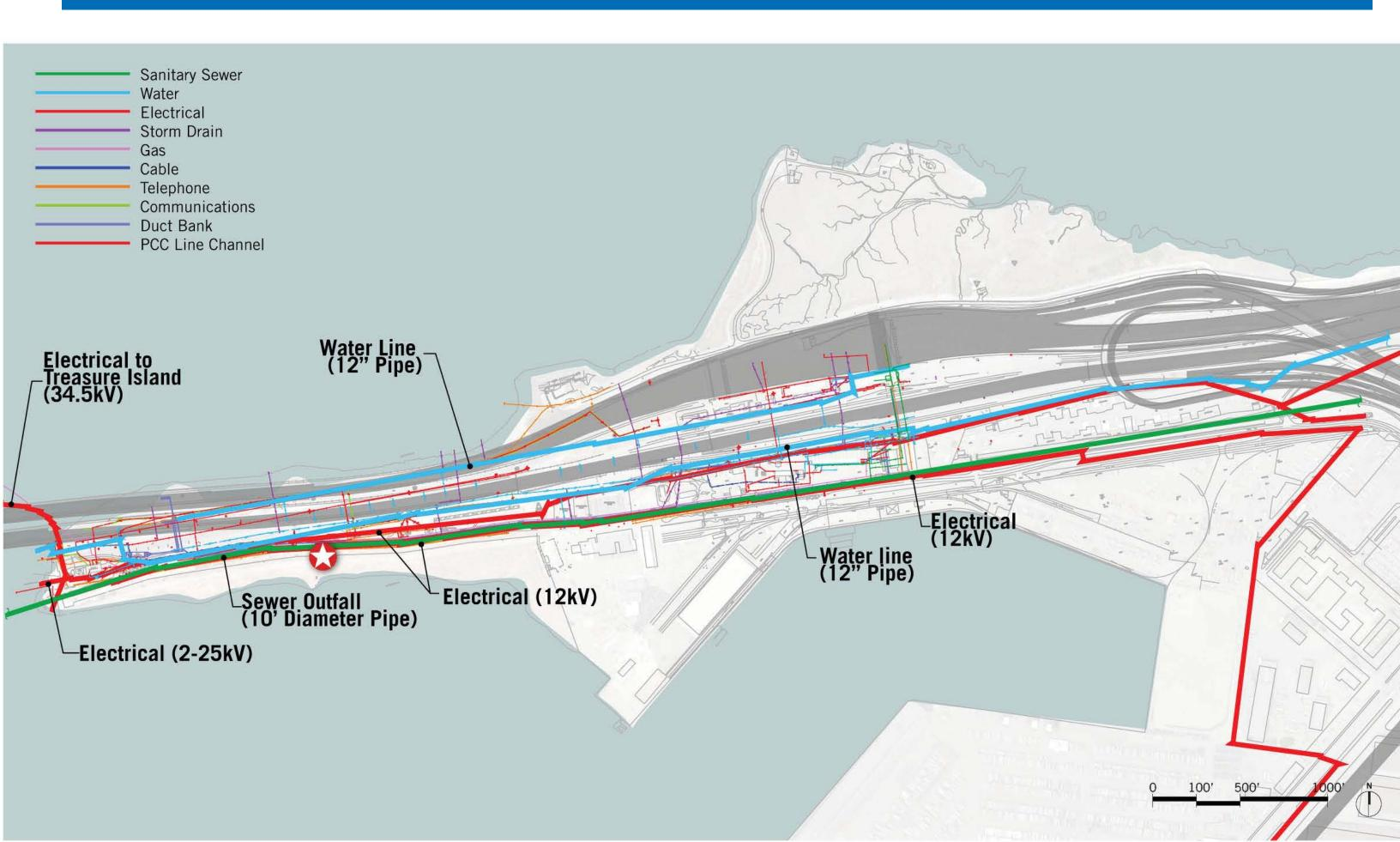


# What have we learned?

- Context
- Ecology
- Site Structures, Utilities, and Easements
- Access
- Landscape Observations



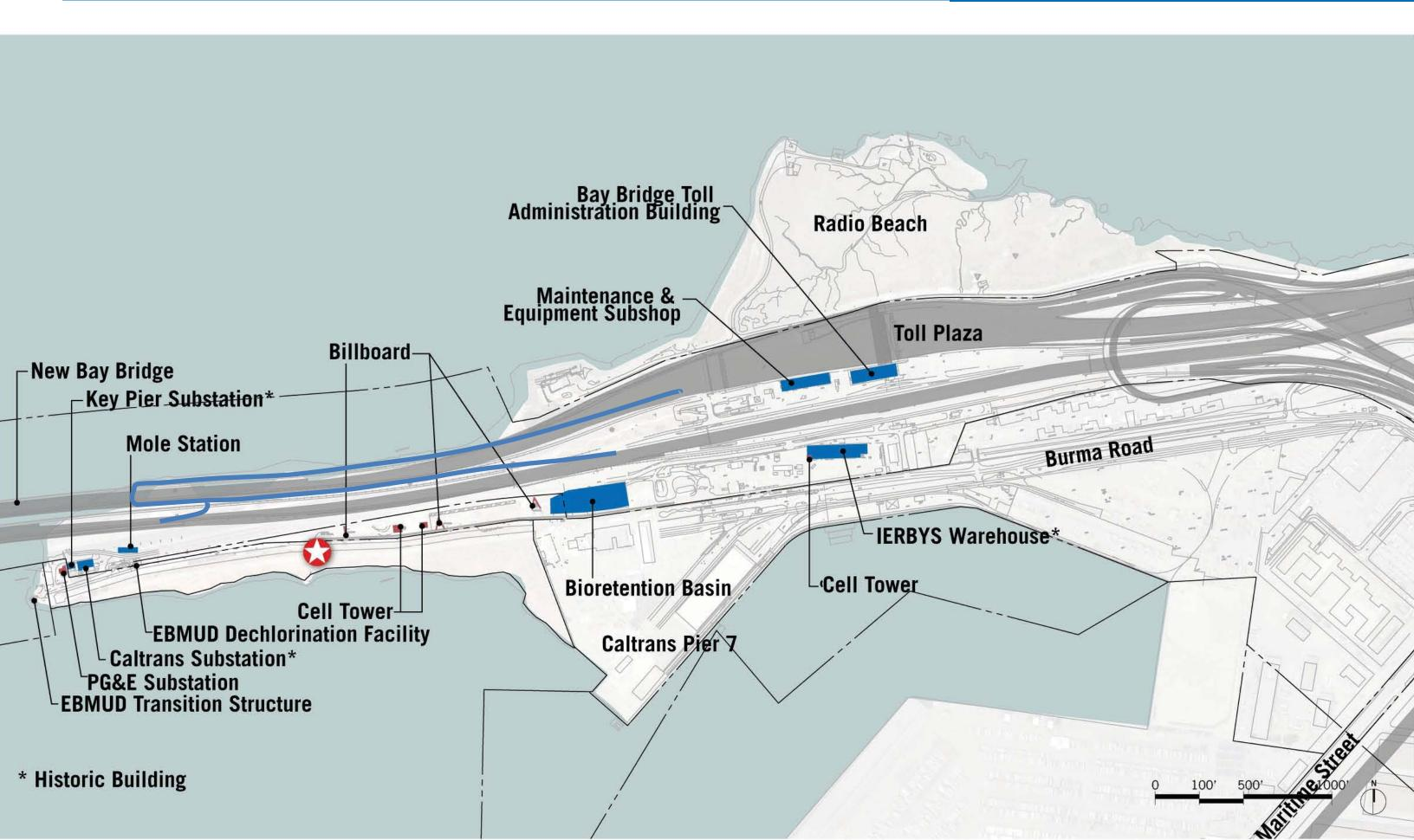
#### SITE STRUCTURES, UTILITIES, EASEMENTS: All Utilities



# SITE STRUCTURES, UTILITIES, EASEMENTS: Bridge Alignment



#### SITE STRUCTURES, UTILITIES, EASEMENTS: Existing Site Conditions



## What have we learned?

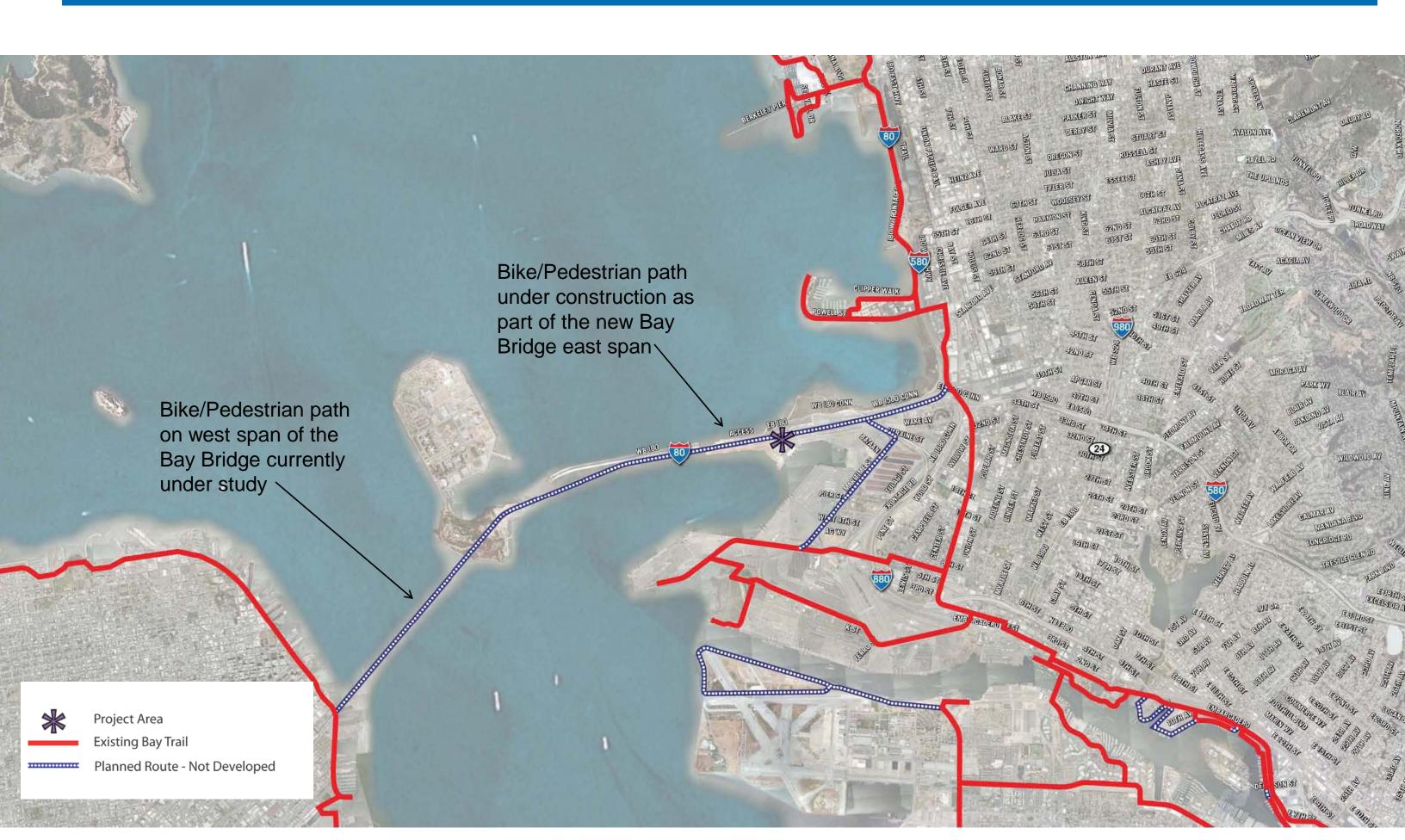
- Context
- Ecology
- Site Structures, Easements and Utilities
- Access
- Landscape Observations



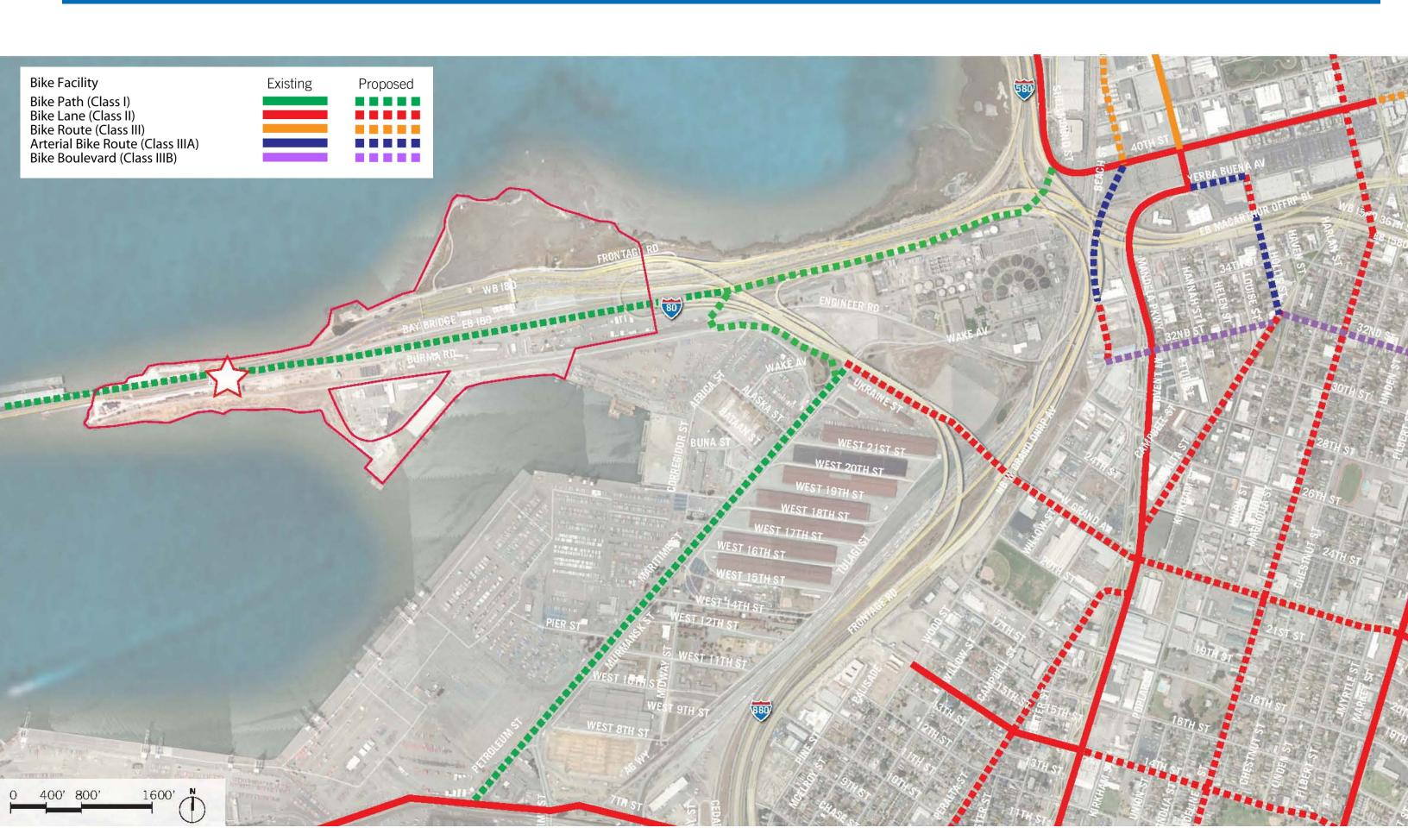
#### **ACCESS: Transportation Context**



#### **ACCESS:** Bay Trail Facilities



#### **ACCESS: Bike**



#### **ACCESS: Bike**



#### **ACCESS:** Bridge Uses







San Francisco Bay Bridge

Pedestrian and Bike Activity on Bay Bridge expected to be greater than on Golden Gate Bridge

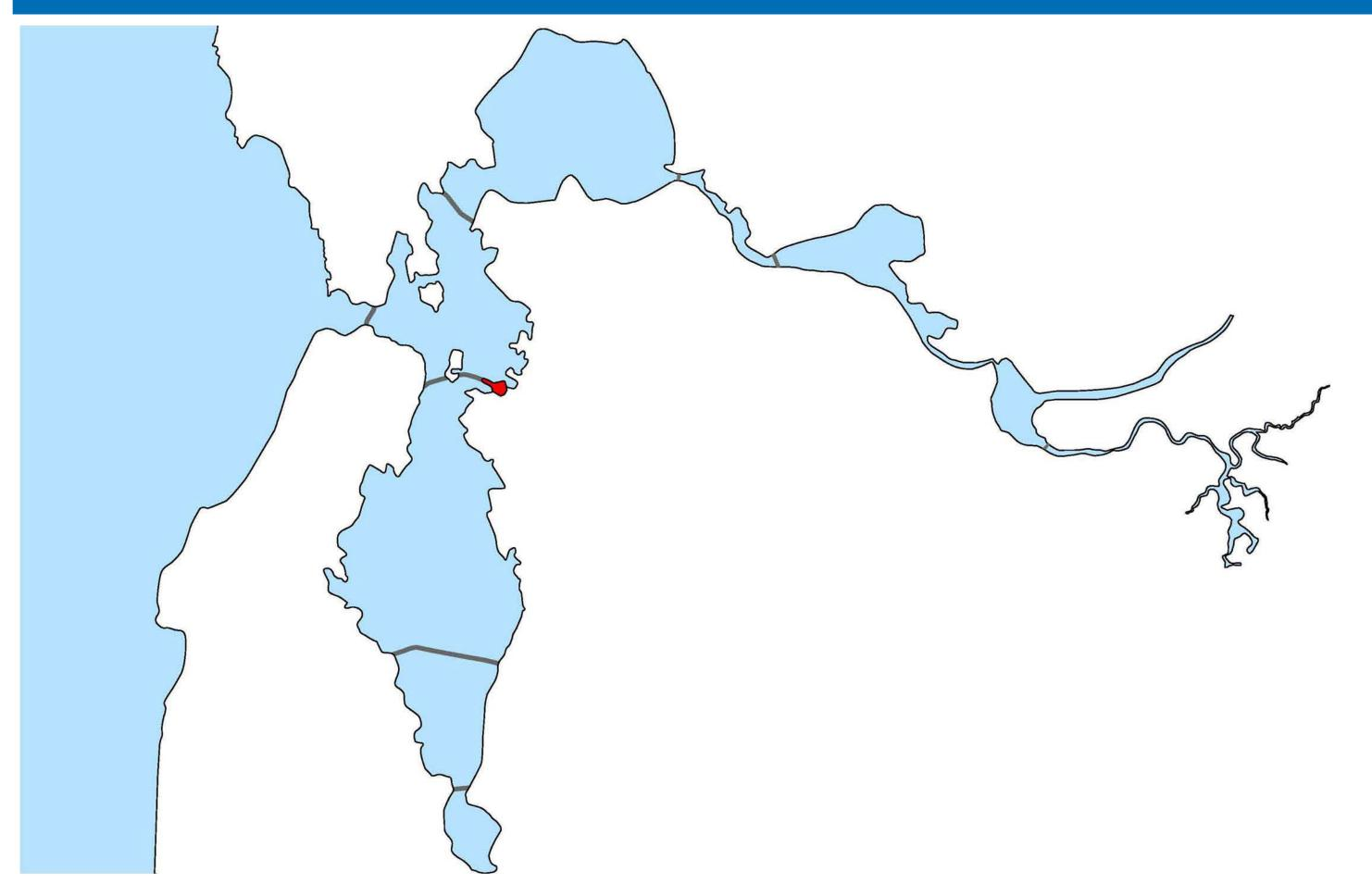
For Comparison: The Golden Gate Bridge	
Pedestrians	250 per hour 12 hours a day, Spring-Fall
Bicycles	220 per hour 12 hours a day, Spring-Fall
Transit	24 Routes stop at the toll plaza
Parking	200 spaces
Vehicles	120,000 per day (compared to 280,000 on SFOBB)

## What have we learned?


- Context
- Ecology
- Site Structures, Easements and Utilities
- Access
- Landscape Observations



#### WATER: COMMUNITY OF BRIDGES



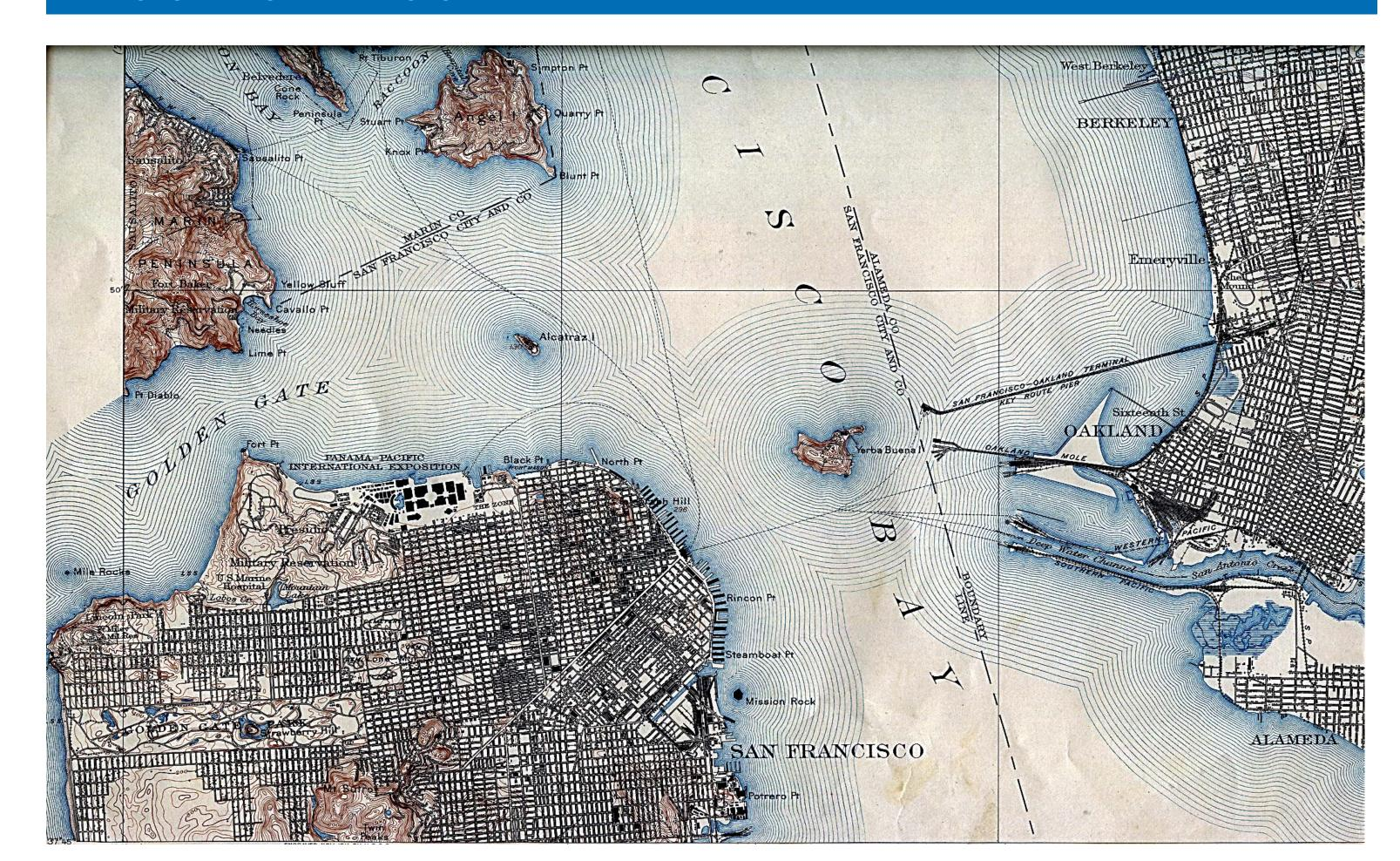
#### WATER: COMMUNITY OF BRIDGES




#### **WATER: HISTORY**



#### TRANSPORTATION AND HISTORY



#### TRANSPORTATION AND HISTORY

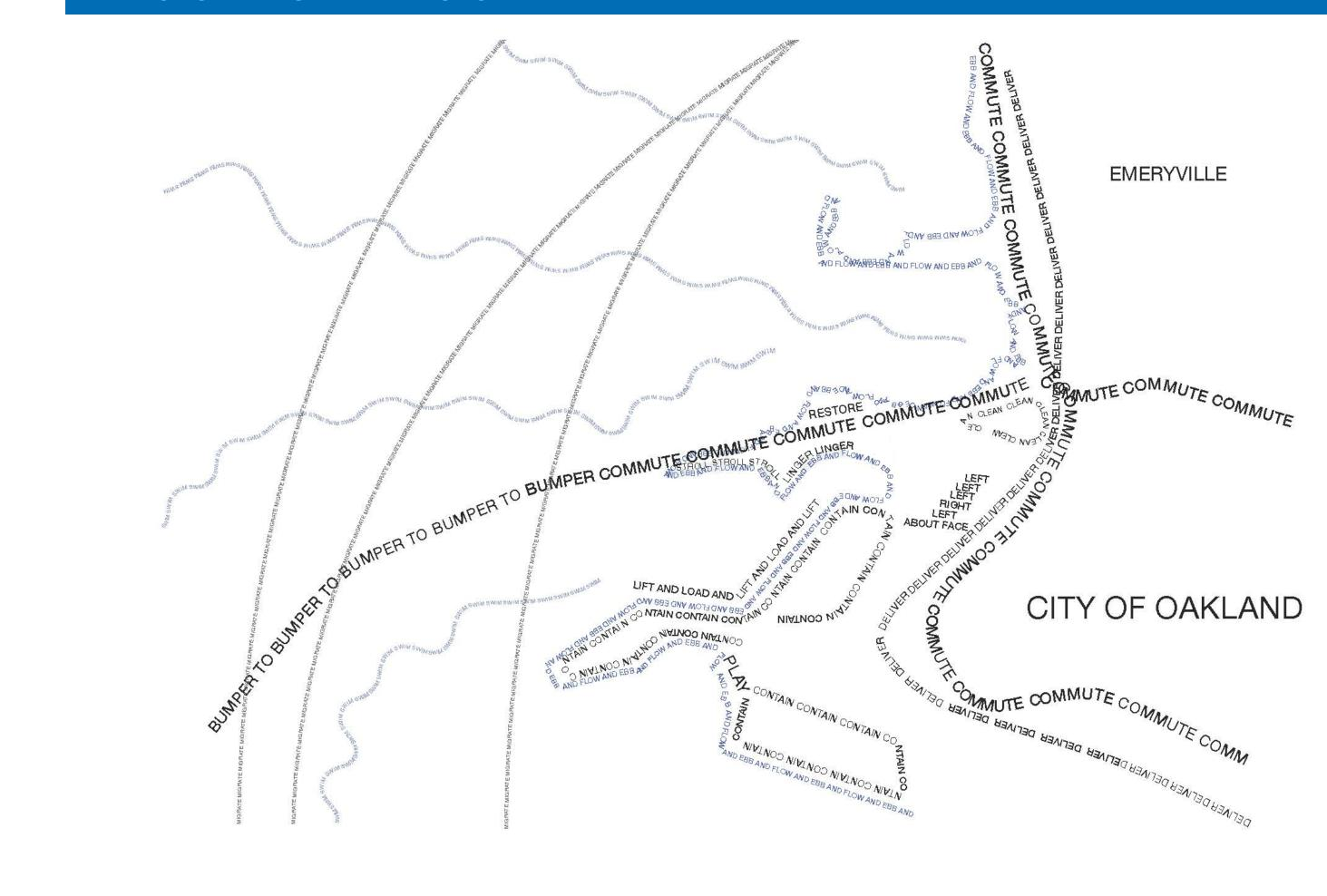


#### **PORT**






#### TRANSPORTATION AND HISTORY



#### **PROCESSION**





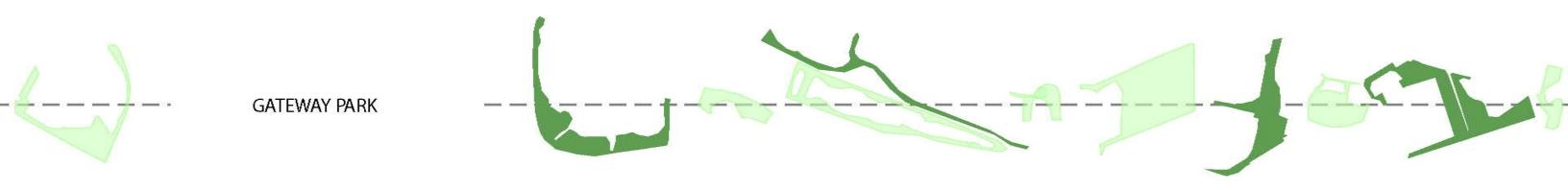







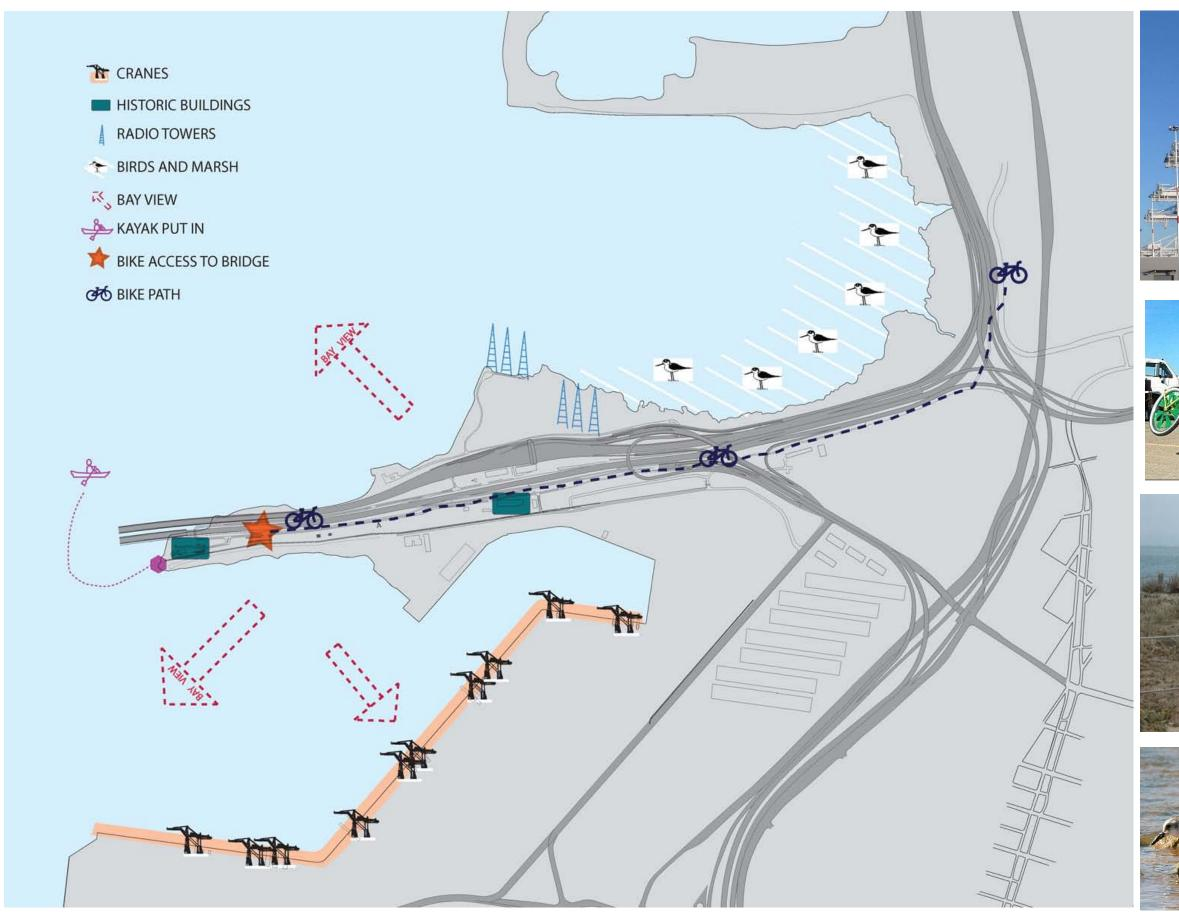


#### **PROCESSION**





#### **FEATURES**













#### **EXISTING BUILDINGS**













#### **EXISTING VEGETATION**










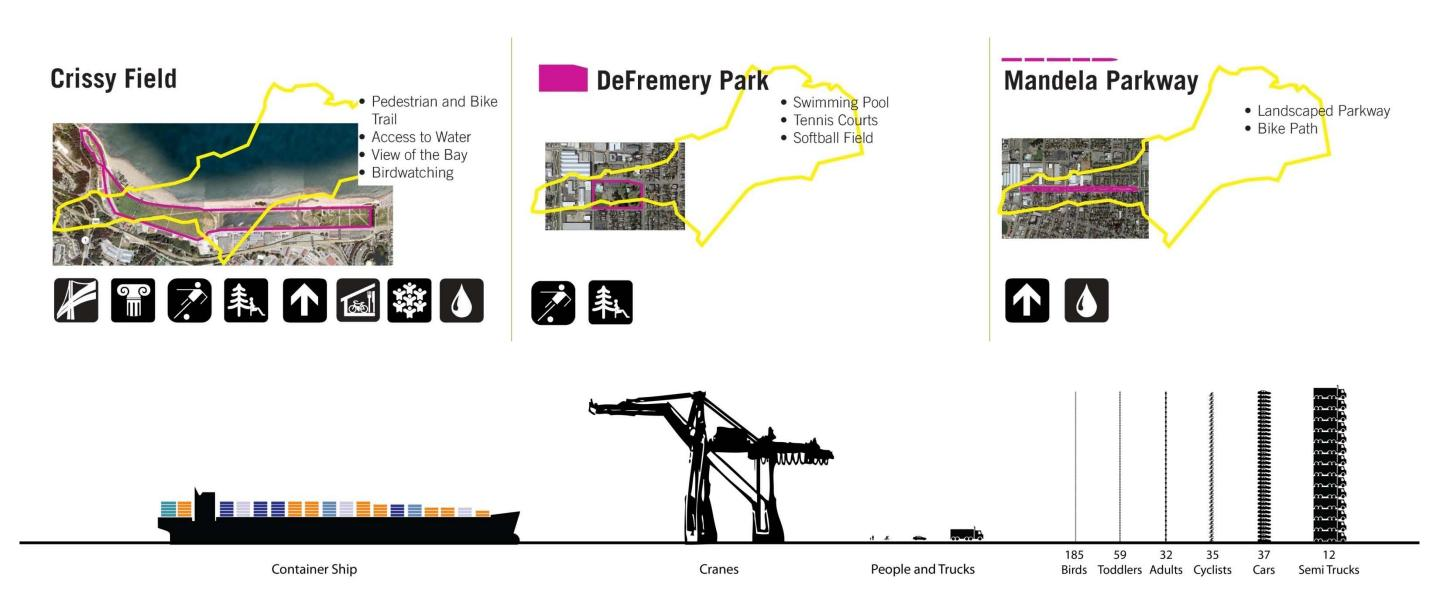
#### LIGHT AND SOUND



#### **SCALE COMPARISONS**

Gateway Park Site - 1" = 1000'





#### **BARRIERS TO ACCESS**










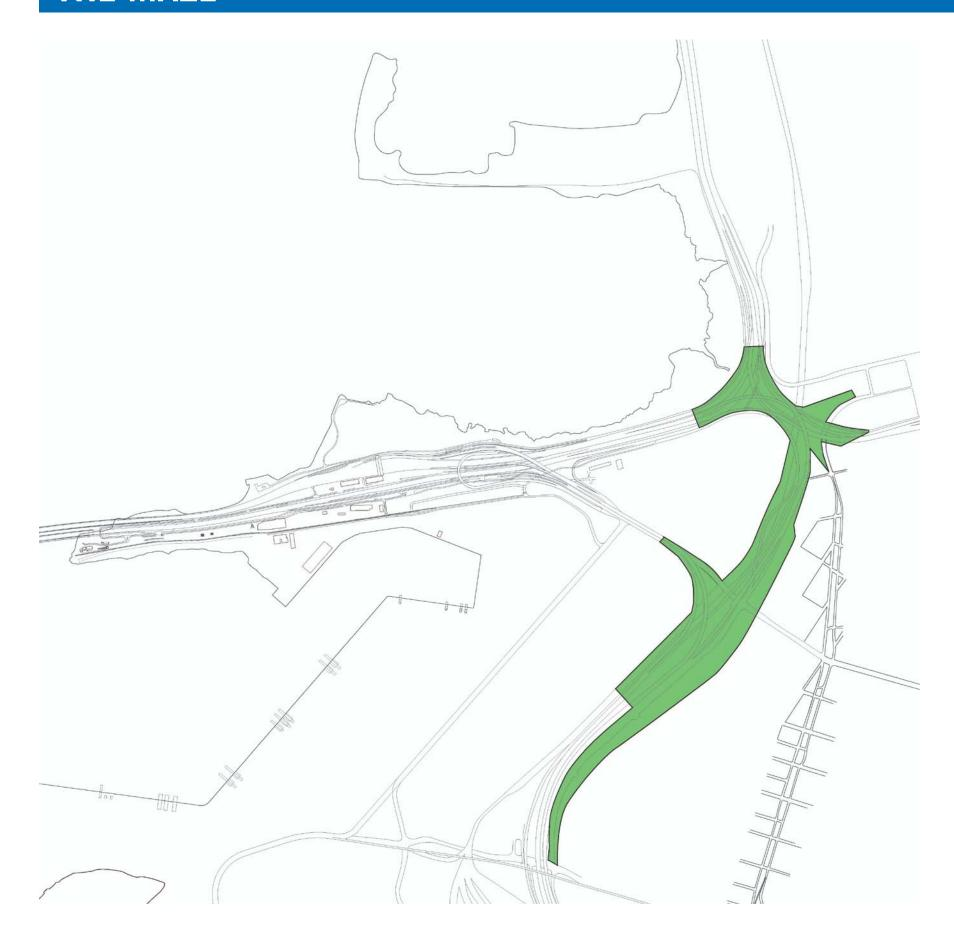
#### **THE MAZE**







#### THE MAZE



# 112 ACRES or 85 FOOTBALL FIELDS

#### **UNDER FREEWAY**










#### WEST OAKLAND











#### **CONNECTIONS: OVER AND UNDER**





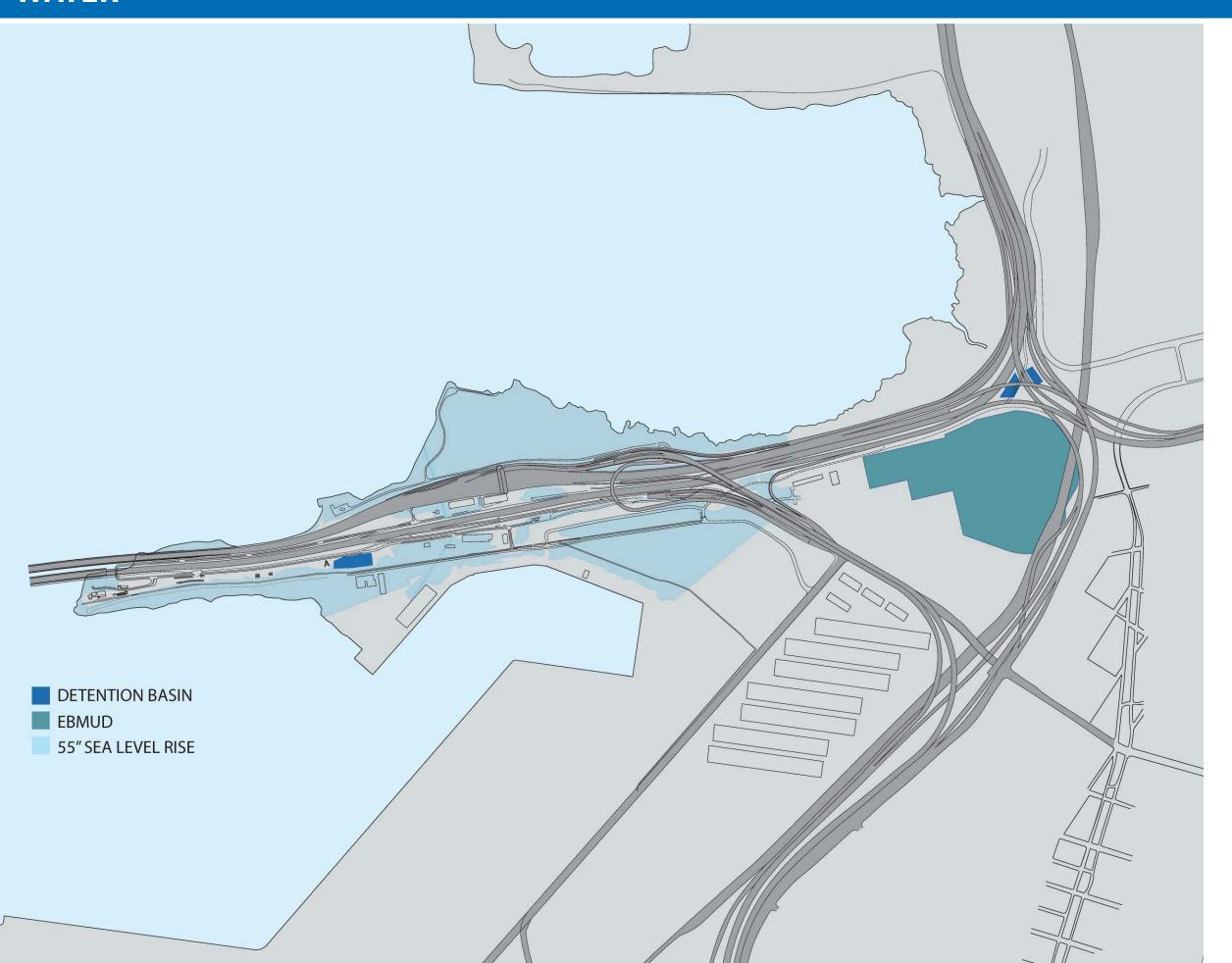








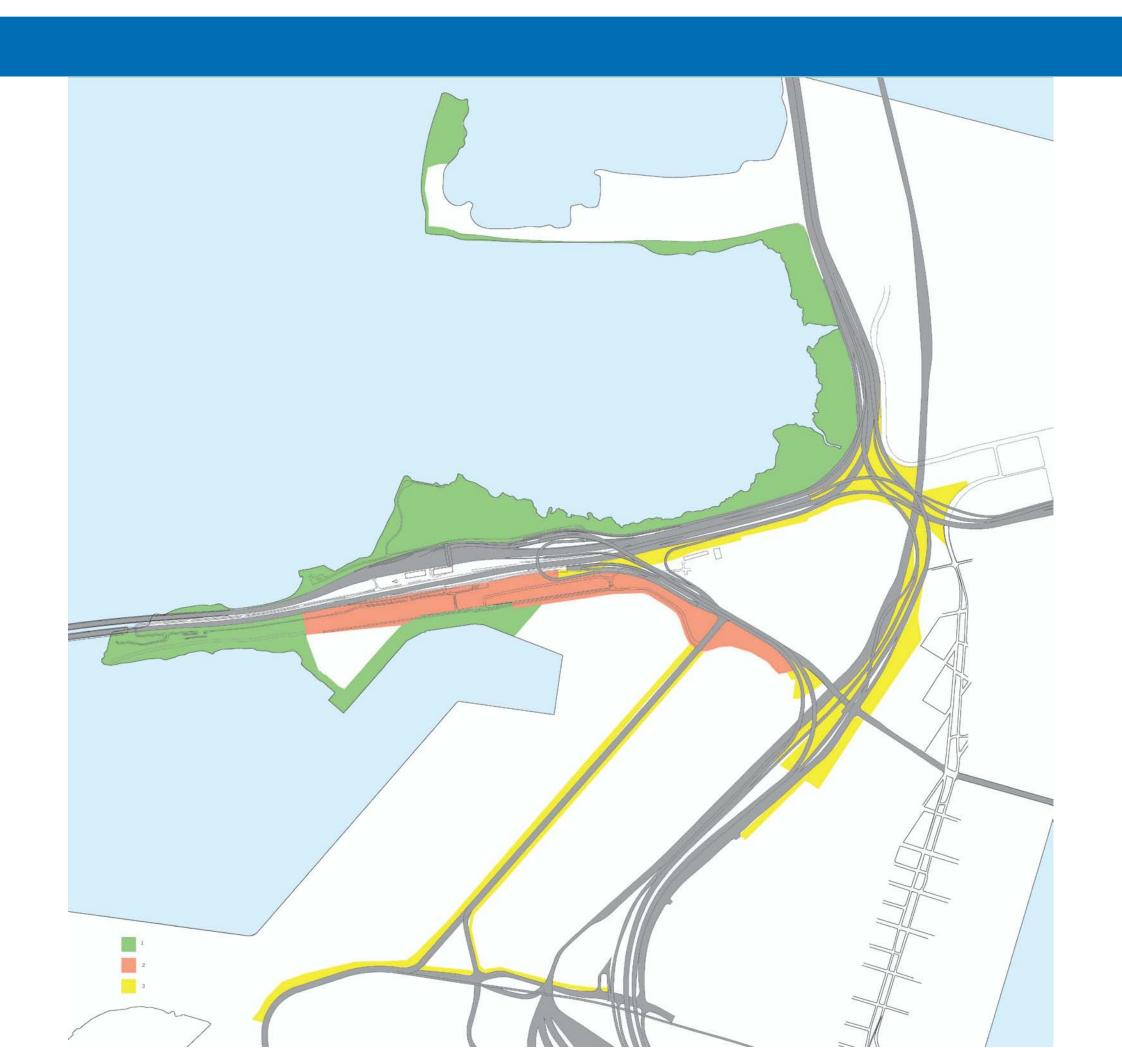
#### WATER












### Program



#### **WHAT IS A PARK PROGRAM?**
































History, Culture, Education, and

Museums



**Active** 



**Passive Recreation Recreation Resources** 



**Environmental Park** 



Access



**Concessions Festival** 



and Events Health



**Public** 

#### PARK PROGRAM: WHAT SHOULD HAPPEN HERE?









Amusement Park/Rides

Amphitheater

Art

Art Events

Beach

Bike rental

Biking

Bird watching

Bocce

**Bridge Anchor** 

Bungee jumping

Café

Community

Concerts

Dog Park

Dog walking

Education

**Events** 

Ferry Terminal

Fishing

Frisbee Golfing

Harbor watching

Hiking

History boards

Identity

Kayak

Kids play

Kite flying

Museum visits

**Observation Points** 

**Outdoor Movies** 

People Watching

Performance

Photography

Picnic

Play - informal fields

Regeneration

Relaxing

Skateboarding

Sport – Fitness

Stormwater Management

Sunbathing

Trails

Tai Chi

Walking

Way Finding

Windsurfing

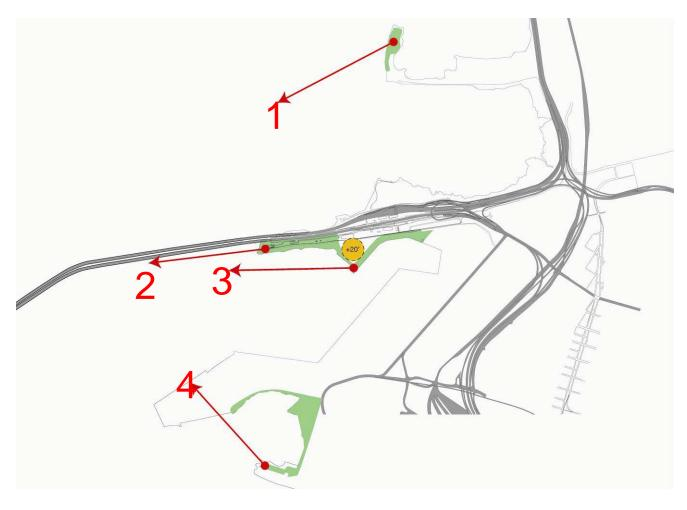
Yoga

#### **SEEING THE BRIDGE**











J

#### **PARKS: BRIDGE ANCHOR**












#### **BRIDGE ENGINEERING MARVELS**






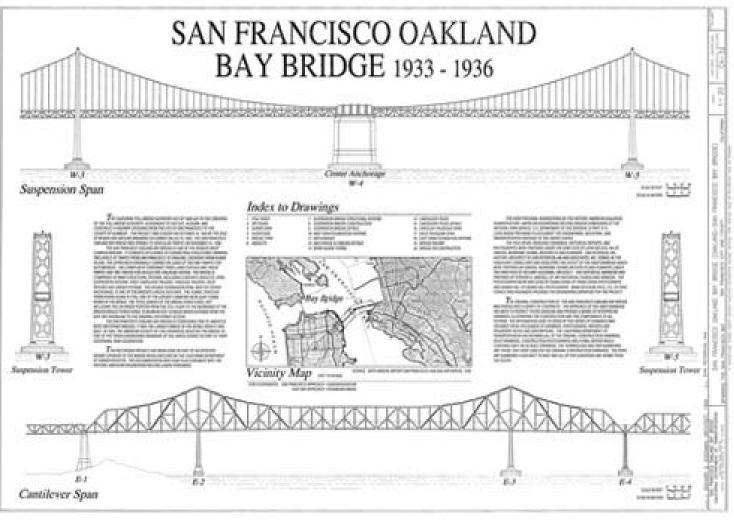






#### **BRIDGE ARTIFACTS**






#### **BRIDGE CULTURE, LEGENDS AND MYTHS**




Movies: Bampinay, The Bullitt, George of the Jungle, Basic Instinct, Shadow of the Thin Man, The Dead Pool, Pursuit of Happiness, Vertigo and the Graduate

Books: William Gibson's <u>The Bridge</u> <u>Trilogy</u>, <u>Little Brother</u>

Videogames: Resistance 2 and Grand Theft Auto San Andreas





# **BIKES, BIKING AND BIKE RENTAL**













#### HISTORY AND EDUCATION













#### **PASSIVE RECREATION**

















#### **BIRDWATCHING**











# **ACTIVE RECREATION**



















#### **BOATING**























### DOGS
























#### **REGENERATION AND SUSTAINABILITY**

















**METRICS** 

### **KIDS PLAY**














## AMUSEMENT PARKS, RIDES, FUN













# CAFÉ AND COMMUNITY















### **IDENTITY - CULTURAL STRUCTURES**











# **EVENTS, OUTDOOR MOVIES, CONCERTS**















#### WHAT WOULD MAKE YOU LOVE THIS PARK?



# 5

# Community Engagement: Key Questions



#### **Goals & Objectives**

- 1. World Class Waterfront
- 2. Park Access
- 3. Community Benefits
- 4. Sustainability and Green Development
- 5. Site and Environment

Did we get it right?

Any goals you would add?

Right objectives to accomplish these goals?

#### **Goals & Objectives**

- A goal is a general purpose or aim for park improvements at the Gateway Park site.
  An objective is a desired future condition that will help the Community meet a broader goal. An objective should be achievable and, where possible, should be measurable and time-specific.

Goals	Place a dot next to the goal(s) you think are most important.	Objectives	Place a dot next to the objective(s) you think are most important.	Comments? !
		Create a park design appropriate to the scale and grandeur of the Bay Bridge East Span.		
2000		Provide visibility to the site from 360 degrees for motorists, pedestrians and bicyclists.		
		Take advantage of the site's setting, views and history.		
World Class Waterfront Create a stunning new gateway to the East Bay that celebrates the		Offer wide-ranging programs for many types of park visitors.		
		Reuse historic structures.		
new Bay Bridge East Span.		Incorporate a museum into the park design.		
		Integrate "artifacts" into the park design that tell of the site's history.		
		Invite visitors from the Bay Area and around the world.		
K		Create attractive, safe and welcoming connections to the site.		
		Provide connections that significantly reduce the physical, visual and operational barriers that now exist.		
Date Assessment		Integrate transit, including bus and ferry service.		
Park Access Maximize access and promote a		Create bicycle, pedestrian and vehicular linkages.		
safe and seamless experience for		Integrate the park into the East Bay Regional Park system.		
visitors.		Connect the park to the Bay Trail and the Bay Water Trail.		
		Provide access to the water.		
		Involve the community as substantive participants in park planning.		
		Provide employment opportunities for building, maintaining and operating the park.		
Community Ponofite		Support economic development on adjacent lands and in West Oakland by creating an attractive setting for such improvements.		
Community Benefits Provide improvements that enhance the health and welfare		Provide opportunities for relaxation, recreation and a unique park experience.		
of all visitors, including local residents.		Provide opportunities for learning about sustainability, natural resources, history and innovations in technology, transportation and industry.		
		Provide educational opportunities for students through outreach to local and regional schools.		
		Bring awareness of sustainability practices into the visitor experience		
23		Exercise sound stewardship of the site's natural and cultural resources.		
Sustainability Make sustainable practices a foundation of the park design and operations.		Use resources, such as wind and water, in ways that maximize benefits while minimizing waste.		
		Maximize the synergy between the park and adjacent development.		
		Minimize maintenance and operational costs, address safety and design for versatility.		
Site and Environment Create a park that is harmonious with adjacent land uses and its natural setting.		Redevelop, redesign or relocate the Caltrans maintenance complex to be compatible with the park and with adjacent redevelopment areas.		
		Design public access to be compatible with the natural resources and wildlife at the site.		



Bridge **Experience** 



History, Culture, Education, and Museums



**Active** Recreation



**Passive** Recreation



**Environmental Park** Resources



**Access** 



**Concessions** 



**Festival** and Events



**Public** Health

Program = activities, bike/ped facilities, events, museums, cafes, performances, and experiences that are anticipated in the design for Gateway Park

- 1. What would bring you to the park?
- 2. What will set this park apart?
- 3. What can happen here and nowhere else?
- 4. What would you like to see
  - ...for your neighbors, the East Bay, the Bay Area
  - ... and for visitors from around the world?

What program should we test?

	Program Types										
	Bridge Experience	History, Culture, Education, and Museums	Active Recreation	Passive Recreation	Environmental Resources	Park Access	Concessions	Festival and Events	Public Health	Wild Card	Wild Card
			7	料	4			<b>F</b>	*Dane	?	?
Some Examples		Port Activity	Rock Climbing Skatelfoarding  Busketball Courts  Kayakings	Sunbathing  Views of the bay  Birdwatching  People-Watching	Regendation Stormwater Treatment Sustainability	Pedestrian Paths  Vehicular Parking  Ionging Itali	Restaurant or Cafe.	Events and Festivals  Outdoor Movie	Community parden  Community parden  Community bearden  Exercise Loop		
Program Ideas											
						1- A		- mn			
										Michigan designation	
								州台			






#### Scale Comparisons: Around the Bay



- Gateway Park is as long as Broadway, from 27th Street to 51st Street.
- An airport runway is about the same length as Gateway Park.
- Gateway Park and the trail along Crissy Field are about the same length.
- Golden Gate Park is twice the length of Gateway Park.



#### Scale Comparison: Parks & Programs



















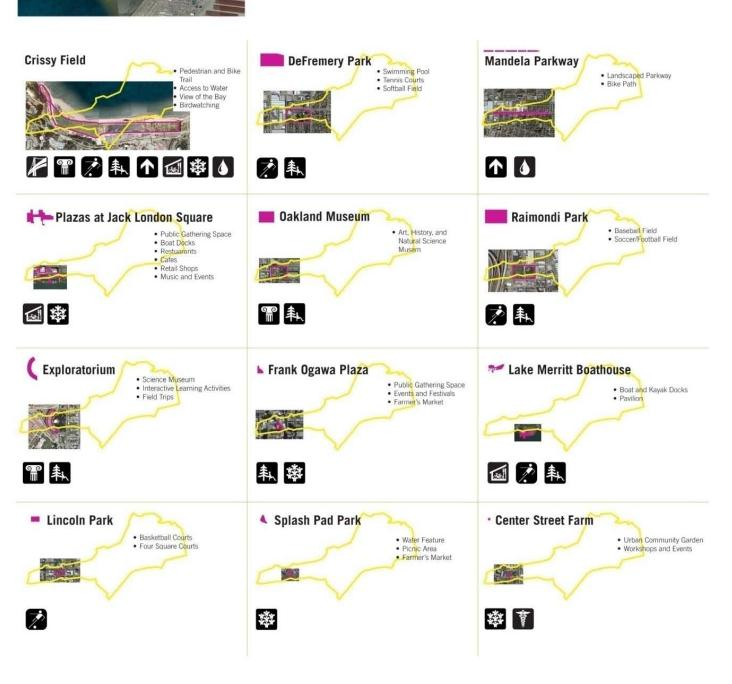






Recreation Recreation Resources





People and Trucks

Scale Comparisons: Around the Bay Scale Comparison: Parks & Programs Stratigne Minimizer Secretarion Secretario DeFremery Park Mandela Parkway BIEL DESU 00 Plazas at Jack London Square Cakland Museum Raimondi Park TA Gateway Park i 75 basketba'l gth of the site. A Frank Ogawa Plaza Lake Merritt Busthoose. An airport as Gateway Park. The leng as swimming 75 laps. TA 4 8 . Lincoln Park 4. Splash Pad Park Center Street Farm E STATE 9 7

# Where will you be coming from?

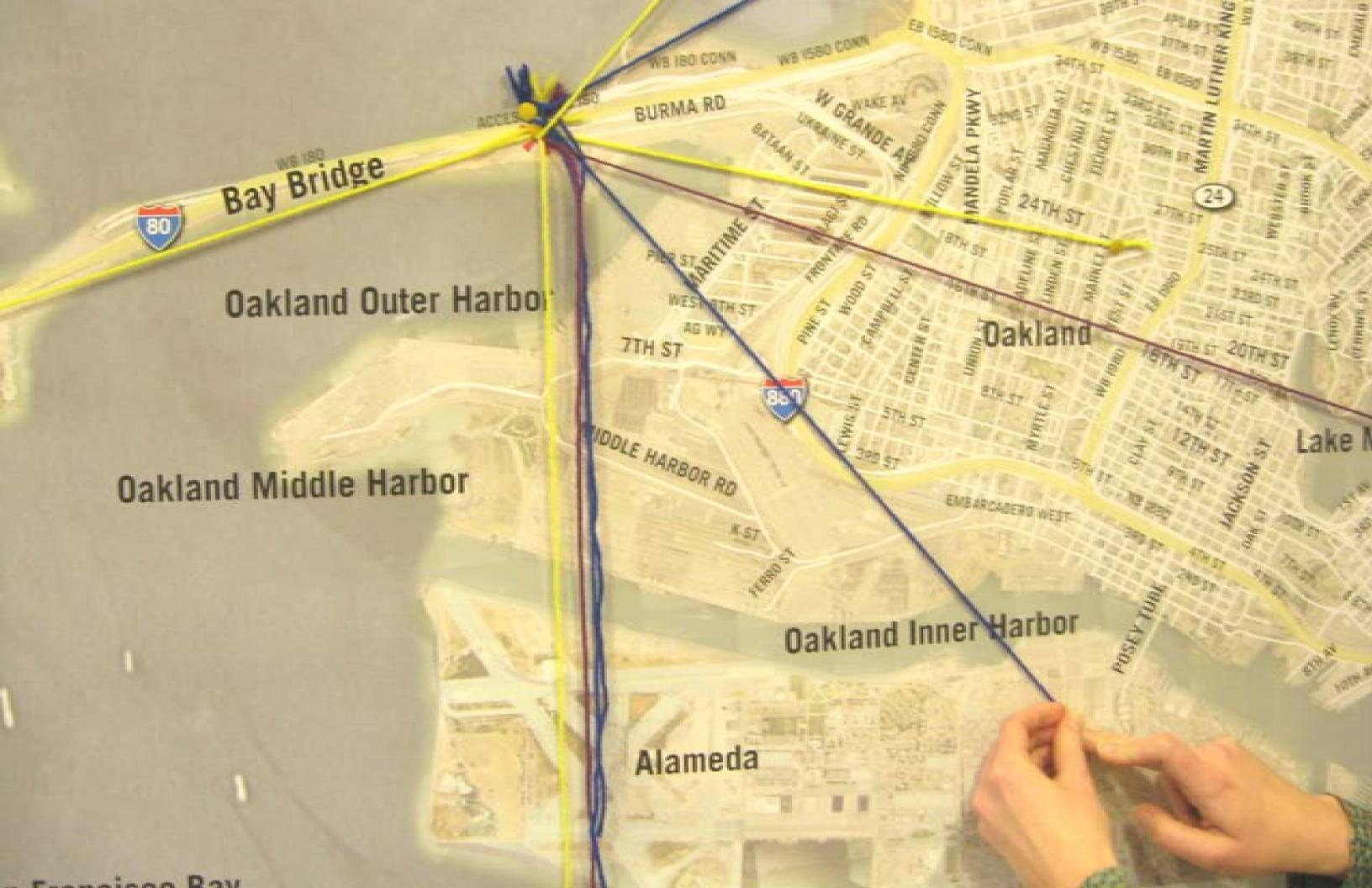
# How will you get there?

- 1. Bike or Walk
- 2. Public Transportation
- 3. Private Car

San Francisco Bay

Cities







www.baybridgegatewaypark.org contact@BayBridgeGatewayPark.org

Let's begin!



JOIN US TO ENVISION GATEWAY PARK



#### **ACCESS: Bike**

